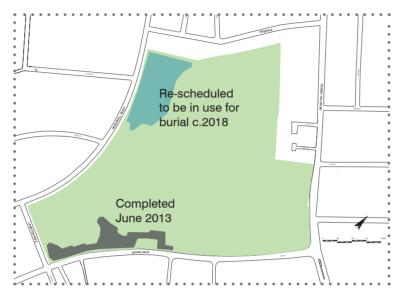
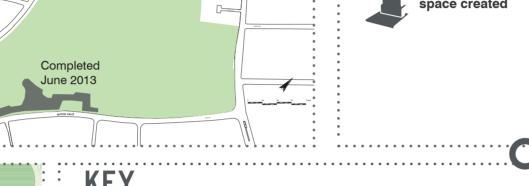
# CAMBERWELL OLD CEMETERY.

# **PROPOSALS**











Gravel strips for Memorials

Bonded gravel

Existing paths

Trees retained

Trees removed

New tree planting

Woodland shrub

retained

Woodland shrubs

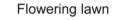
Secondary woodland



Native hedegrow planting









Bird and bat boxes Logs and wood piles Logs and deadwood



Conservation Buffer

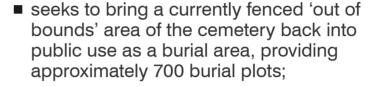


Low fence

Approximate extent of existing tipped stockpile

# **KEY FACTS**

## The Proposal:



- retains many significant mature trees and integrates them into the new layout;
- involves the clearance of existing self seeded shrub vegetation, and the removal of 19 sigificant trees;
- includes clearing poor quality soils and unsuitable materials which have resulted from past unauthorised waste disposal;
- requires land modelling and additional soils to prepare the site for burial, and make it safe for public access;
- retains existing vegetation and significant trees to the Underhill Road and Ryedale boundaries;
- includes biodiversity enhancements through native tree and shrub planting;
- includes a new cemetery pathway and the refurbishment of an existing pathway;
- requires a temporary site access point for construction traffic from Langton Rise.







